

DCHC MPO Board November 4, 2020



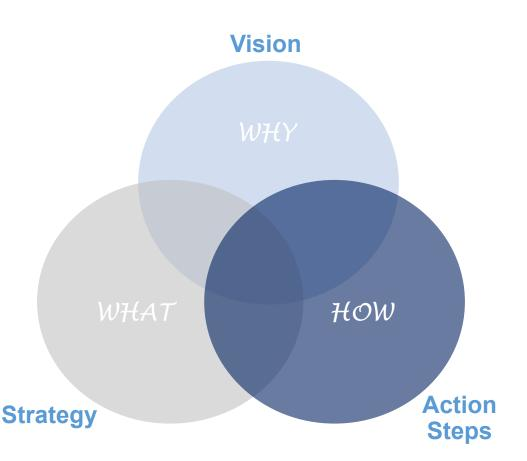


- Study initiated in 2018
- Phase I: Vision and Goals
 - Public Engagement Round 1: Winter 2018-2019
- Phase II: Recommendations and Corridor-Specific Visions
 - Public Engagement Round 2: Summer 2019
- Draft Final Plan
 - Public Engagement: June-July 2020
- Durham City Council Plan Adoption October 2020
- MPO Presentation November 2020
- MPO Future Action: Incorporate into CTP, 2050 MTP, SPOT submissions, NCDOT project development processes, UPWP Special Studies, etc.



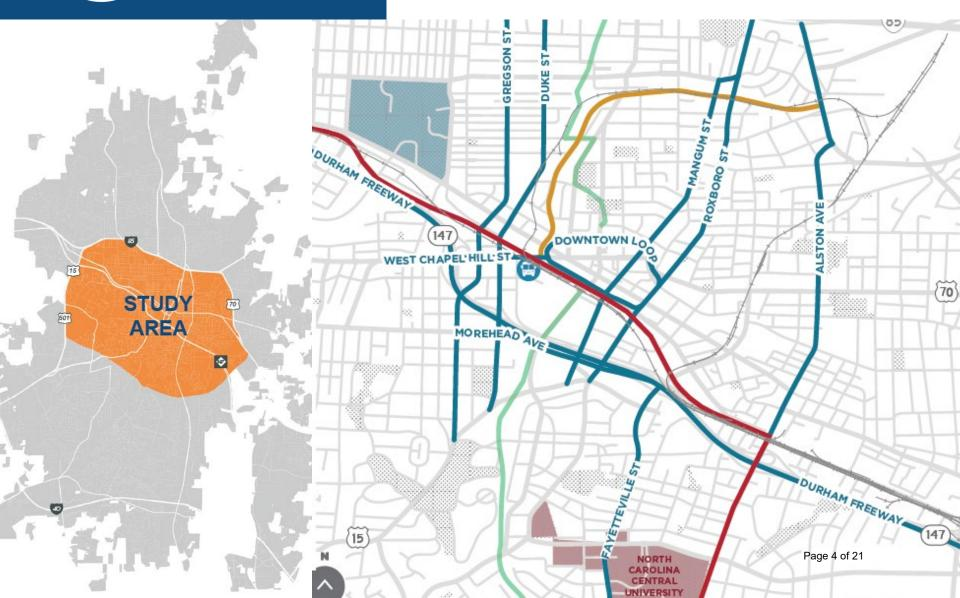
Project Scope

- Establish mobility goals, strategic vision and priorities
- Collect data and conduct assessment
- Engage the community throughout the process
- Participate in concept development exercises
- Develop a draft and final downtown transportation study





Study Area

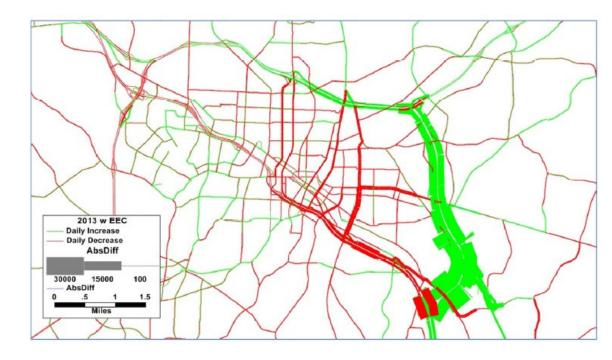


MOVE DURHAM CENTRAL DURHAM TRANSPORTATION STUDY

MPO Board 11/4/2020 Item 14

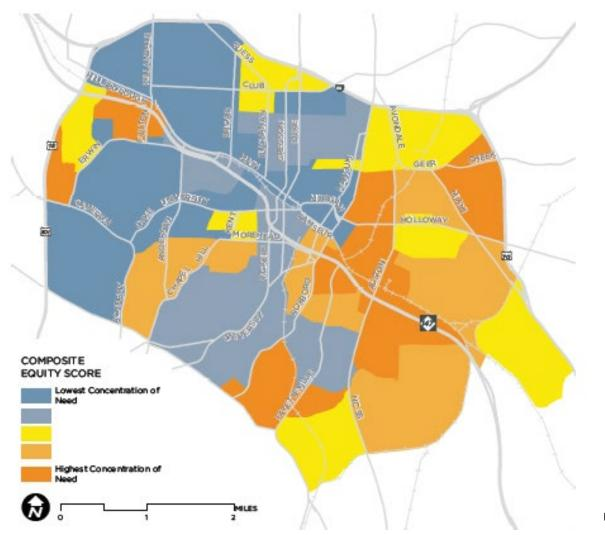
Existing Conditions

- Equity Analysis
- Safety Analysis
- Destination Generators
- Traffic Volumes
- Travel Patterns
- Traffic Forecasting
- Land Use
- Previous Planning + Design Efforts





Equitable Access

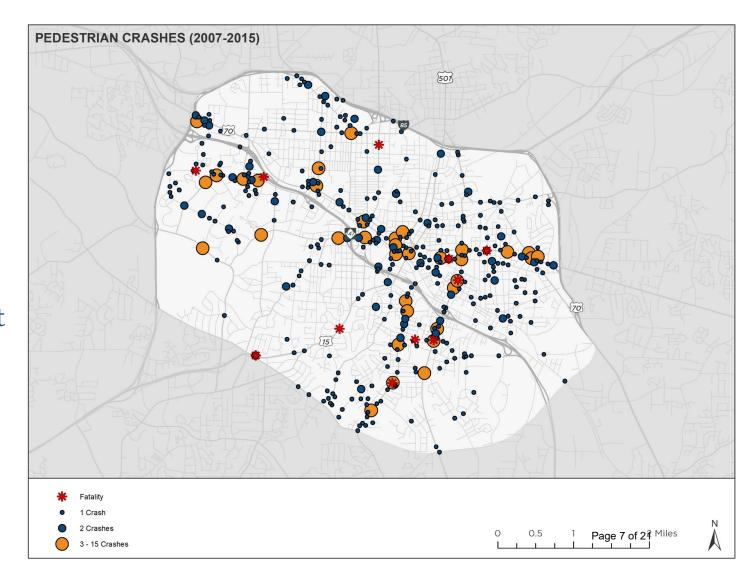




Pedestrian Crashes

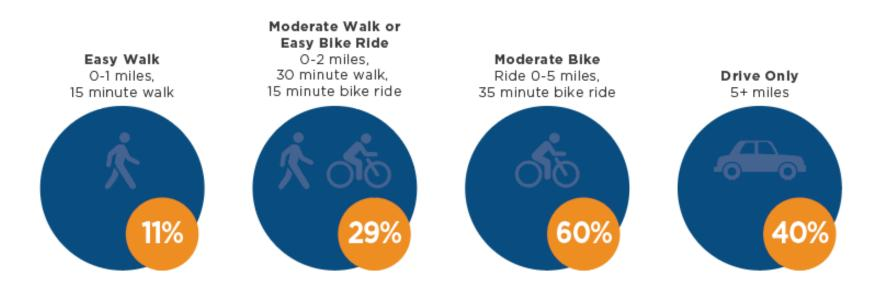


Alston Ave Fayetteville St Erwin Rd Holloway St Miami Blvd



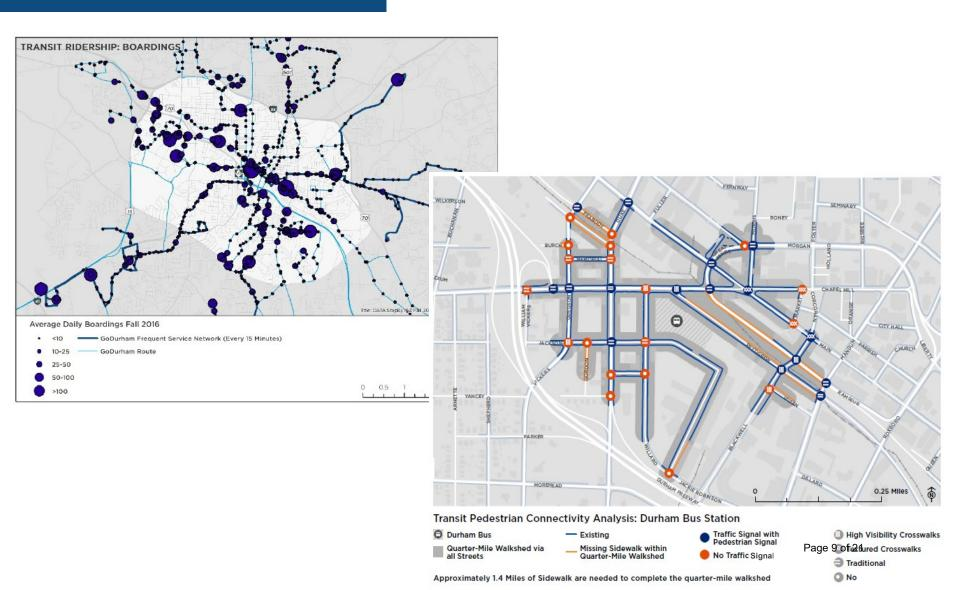


Trip Length MPO Board 11/4/2020 Item 14 All Trips, Every Day





Transit Access





Phase I MPO Board 11/4/2020 Item 14 Outreach Summary





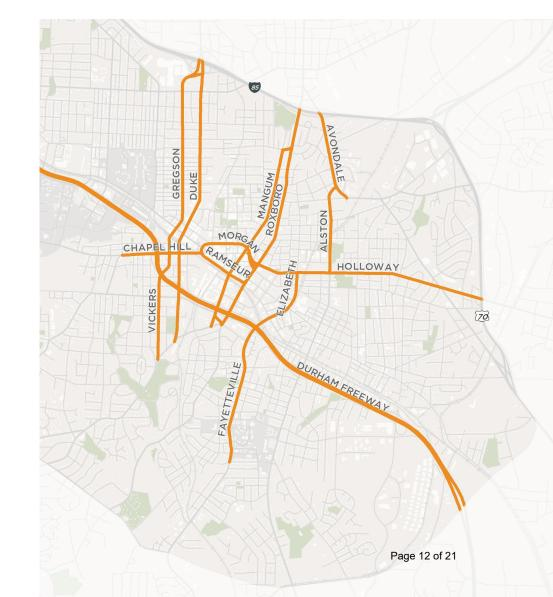


Whether traveling by bus, foot, bike or car, people in Central Durham will be able to move safely and reliably.

A more convenient and connected multimodal transportation network will ensure that moving in Central Durham is affordable and equitable for all.



Priority Corridors



Primary Goals:

- Introduce High Frequency Transit + Improved Access
- Increase Biking
- Increase Walking
- Calm Traffic
- Increase Safety (Reduce Crashes + Increase Comfort)
- Improve Streetscapes



Phase II MPO Board 11/4/2020 Item 14 **Outreach Summary**





Corridor Surveys Completed 1,372 1,217 Online Paper Entries Entries

40 **Freeway Specific** Surveys



13 Community

Events Attended

Encouragement **Tactics Include:**

Interactive activities

Bicycle Raffles

Food

City of Durham Gear

Child Activites



Community Presentations +Intercept Surveys at:

> North Carolina **Central University**

> > Durham Tech

Chapel Hill Street



1,196

Projects Flyers sent to community residences adjacent to priority corridors



Phase II Dutreach Summary

		089	The second se
	Online Surveys	Paper Surveys	Community Events + Presentations
Avondale Dr & Alston Ave	68	220	12
Chapel Hill St	159	104	8
Downtown Loop	171	114	8
Duke St & Gregson St/Vickers St	396	125	7
Durham Freeway	144	165	6
Fayetteville St & Elizabeth St	124	142	14
Holloway St	70	173	10
Mangum St & Roxboro St	240	174	Page 14 of 21

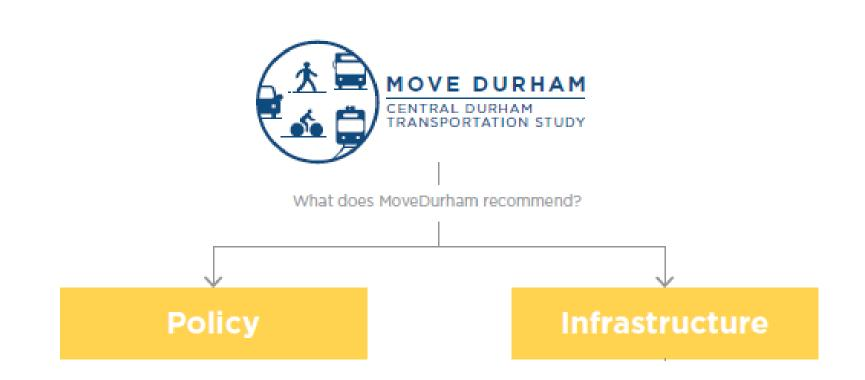


MOVE DURHAM CENTRAL DURHAM TRANSPORTATION STUDY

Recommendations



Recommendations



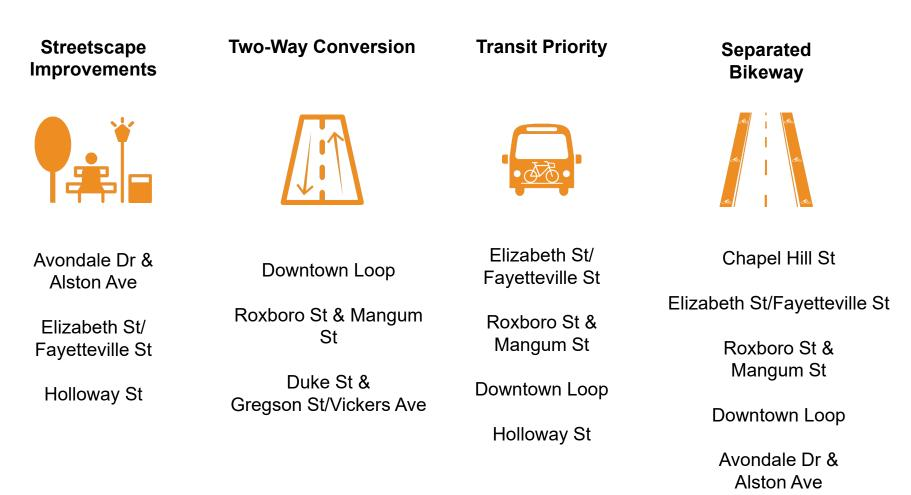


Infrastructure Recommendations

- Short-Term Recommendations
 - Routine but increased effort
 - Applied throughout the study area and incorporated into corridorspecific recommendations
 - Ex. Sidewalk repair, sidewalk gaps, bike facilities through re-striping, bus stop amenities, etc.
- Long-Term Recommendations
 - Require identification of new or greatly expanded funding programs
 - NCDOT approval concerns and roadway maintenance questions
 - Corridor-specific recommendations



Long-Term Vision



Page 18 of 21



NCDOT Statement

- "We are committed to improving streets for all users and the type of changes noted in the plan is consistent with our Complete Streets Policy and Guidelines."
- However, approval would be provided on a case-by-case basis considering the following:
 - Roadway capacity and need for turn lanes
 - Changing Character of Roadway
 - "The State Highway system inside corporate limits is intended to consist of major streets and highways necessary to move volumes of traffic efficiently and effectively from points beyond the corporate limits to major business, industrial, governmental and institutional destinations located inside municipalities."



Durham Freeway

- Improve connectivity
- Maintain and improve access
- Incorporate discussions about the future of NC 147 into the Comprehensive Plan process
- Delay current TIP project U-5937.
- Coordinate with NCDOT and DCHC MPO on a comprehensive study of the future of NC 147 based on equitable engagement



Looking east at the Durham Freeway from Briggs Ave overpass



Looking north at Duke St overpass



Questions?

