

Collector Street Plan

May 9, 2018



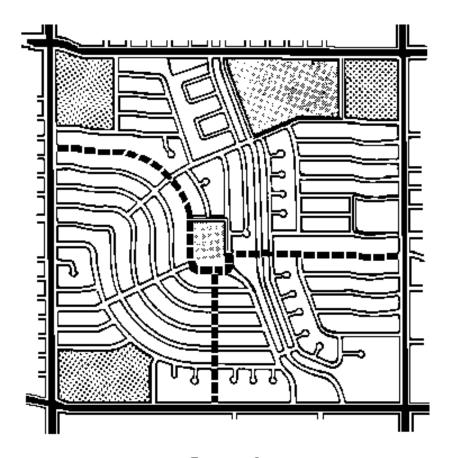
Today's Objective

- Background on collector street planning at DCHC MPO
- Understand benefits of collector street planning
- Identify possible issues
- Get any needed direction from MPO Board




What is a collector street?

They form the intermediate link between local streets and arterial streets in the roadway network.



Legend







What are the benefits of a collector street?

- Greater distribution of traffic, reducing overall traffic congestion and the concentration of traffic on major roads for short trips.
- Improved routes for pedestrians, cyclists, buses, cars, deliveries, and emergency response vehicles.
- Reduced travel times without faster speeds.
- Delay or avoidance of widening major arterials beyond four lanes.





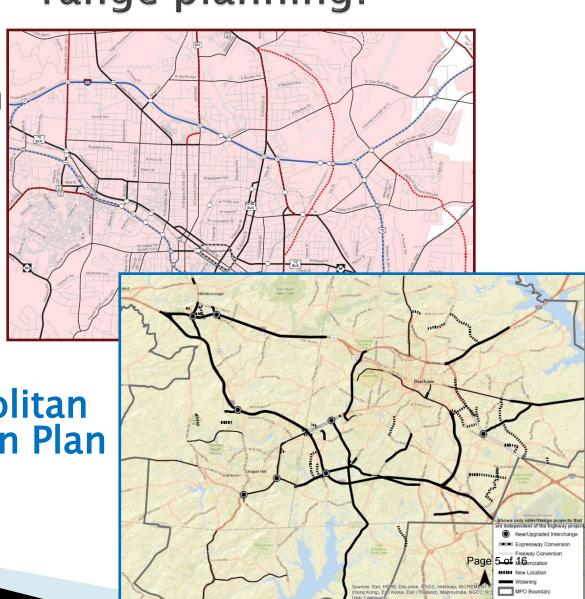
Where is MPO in longrange planning?

Comprehensive Transportation Plan (CTP)

Adopted June 2017

2045 Metropolitan Transportation Plan (MTP)

Adopted March 2018





Where is MPO in longrange planning?

Corridor Plans

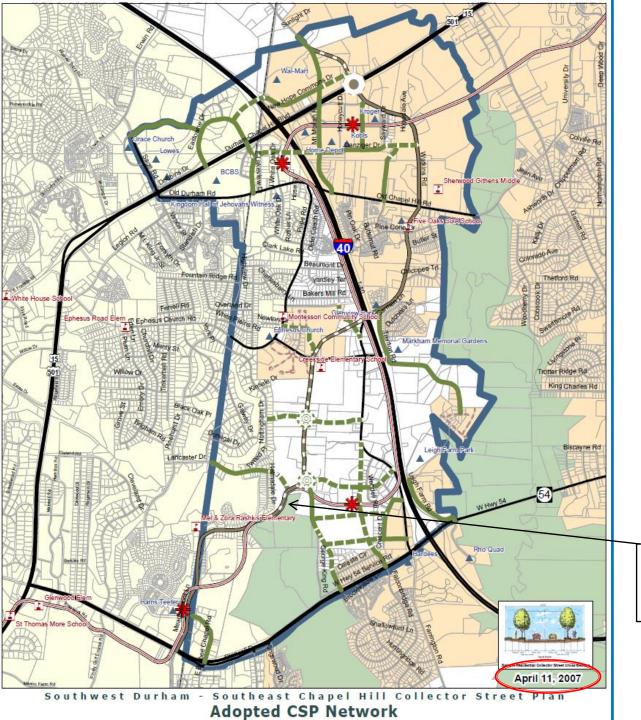
- NC 54/I–40 Corridor Study (2012)
- US 15-501Corridor Study (2014) (Chapel Hill to Pittsboro)
- NC 98 Corridor Study (2018)
- NC 54 West Corridor Study (2019)
- US 15–501 Corridor Study (2019)
- Downtown Durham Transportation Study (2019)

Transit

- Durham-Orange Light Rail Transit FEIS (2016)
- North–South BRT (2016)

Feasibility Studies

- I-40 Express Lanes Feasibility Study
- NC 147 Feasibility Study
- NC 54 Widening, from I–40 to NC 55
- NC 751 Widening, NC 54 to US 64
- Northern Durham Parkway



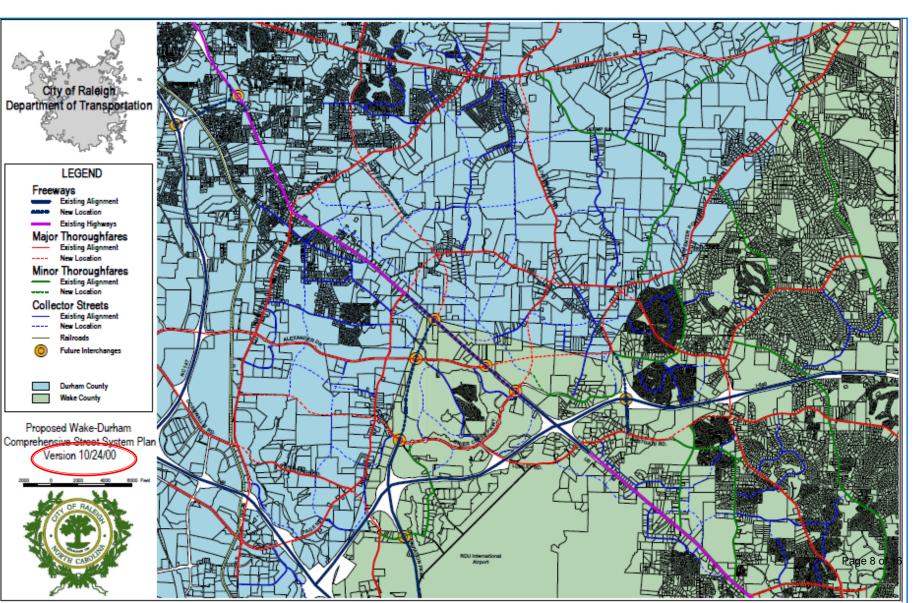
Collector Street Plans

Southwest Durham/ Southeast Chapel Hill Collector Street Plan

Southwest Durham Drive alignment was changed in 2045 MTP

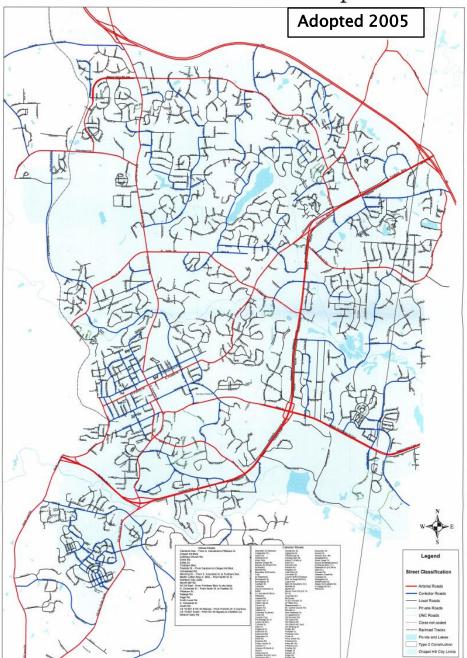
Collector Street Plans

Wake-Durham Comprehensive Street System Plan

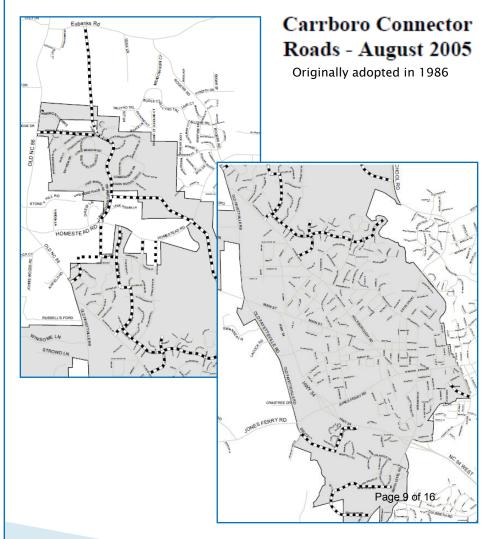


Town of Chapel Hill Street Classification Map





Collector Street Plans



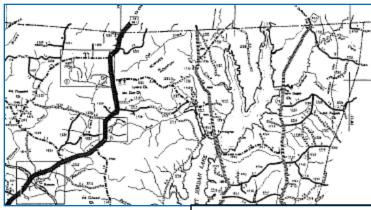
Town of Hillsborough

ROAD CLASSIFICATION SYSTEM*

Adopted 1998

Collector Street **Plans**

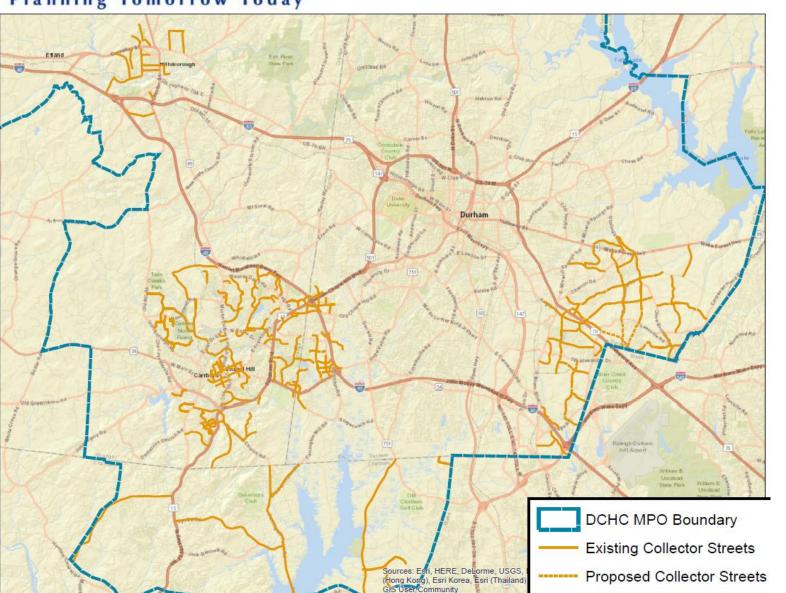
RECOMMENDED CHATHAM COUNTY THOROUGHFARE PLAN



Adopted 1983, superseded by CTP



And, when you put all those different collector street plans together, they look like this...





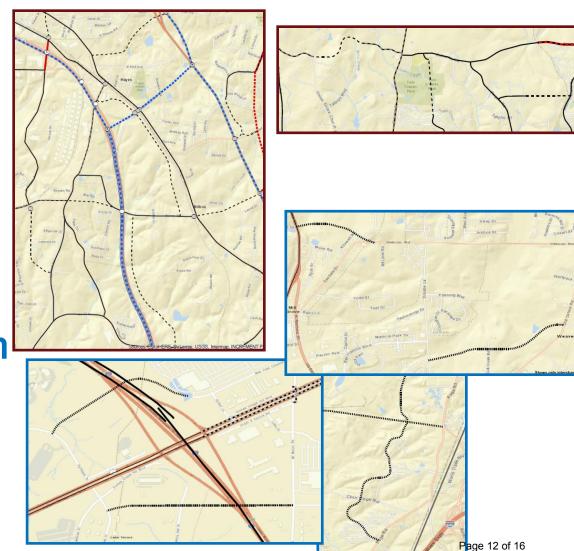
Adopted June 2017

Collector Streets Sneaking into Long-Range Plans

Comprehensive Transportation Plan (CTP)

2045 Metropolitan Transportation Plan (MTP)

Adopted March 2018





Collector Streets Needed in Corridor Plans

Example of missing connections along NC 98 corridor.

- = connection exists
- = connection does not exist





MPO Collector Street Plan

<u>Purpose</u>

Citizens, the development community, and government staff will use the plan to encourage the construction of a collector street network.

How Used

- Development professionals will know where to include collector streets in their plans for new developments
- Local governments, the NCDOT, elected officials and citizens will use the plan to evaluate submitted development plans



Issues to Consider

- Local government wants to continue using current collector street plan
 - OK! Can decide to not adopt MPO plan
 - Local and MPO plans can still integrate
- How collector plan relates to 2045 MTP and CTP?
 - Given road hierarchy in CTP, might be best to relate it to CTP
- Some citizens might not want their street to be a designated collector or want the connectivity
 - Educate and communicate purpose, need and vision of collector streets



Next Steps

- Determine level of local government participation
- Identify methodology and schedule
- Create public participation plan